## Staff Report Ordinance O-41-15

## A COMPREHENSIVE ZONING MAP AMENDMENT AND TECHNICAL UPDATE

The City of Annapolis' most recent official zoning maps are dated July 2005 and are housed in the Department of Planning and Zoning and available online at: http://www.ci.annapolis.md.us/government/city-departments/planning-and-zoning/zoning-maps

They were produced under a contract with JMT, a GIS mapping company, and were the City's first zoning maps based on a new digital GIS data layer. At this time, there are several reasons to comprehensively update these maps. In broad terms, there are four main factors that require technical adjustments:

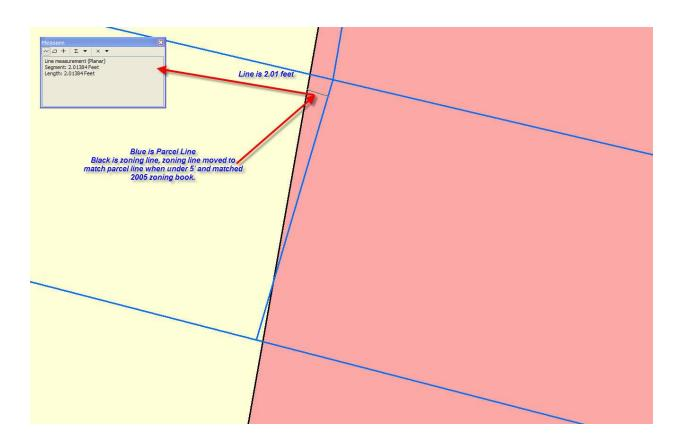
- New State Department of Assessment and Taxation (SDAT) Tax Map Grid: SDAT
  produced a new parcel mapping grid in 2009. This puts the city in a square grid system
  making referencing much easier, but it does cause a number of alterations to the previous
  format for parcels and properties. This change in grid forced SDAT to modify a significant
  number of parcel numbers. The new grid system is incorporated as the new zoning grid so
  that City maps coordinate with the State's tax maps.
- Changes to the mapped parcel boundaries and overall improvements in mapping accuracy: As technology develops and data collections improve, digital mapping is increasing in accuracy. The City went through a comprehensive parcel review to better align the parcel boundaries that we have on file with the true boundaries for each property. In comparisons done by the City GIS Coordinator Shawn Wampler in the Management Information Technology Division (MIT), it was determined that many parcel lines shown on the 2005 maps were significantly misplaced and required an intense review and edit. All corrections to mapped parcel lines were made only after referencing plats and aerial images that more accurately reflect the true parcel boundaries. In moving the parcel lines, zoning lines were also affected. This led to a review of the zoning boundaries.
- Correcting mistakes and oversights made during JMT's mapping process: Since the adoption of the July 2005 maps, staff in the Department of Planning and Zoning and the GIS Coordinator have found a number of mistakes made in the 2005 digitization process that go beyond the point mentioned above regarding advancements in mapping technology. These mistakes are generally minor, as described on the following pages; however, they do need to be corrected to be in accordance with the original intent of the ordinance. JMT did make some, but not all of the needed corrections, and produced new and updated maps in August of 2006. Once the City hired its own GIS Coordinator in the Fall of 2005, it then became possible to initiate an internal process to coordinate mapping updates.
- **General updates:** In order to capture rezonings approved by City Council, recently annexed parts of the City, and other changes in the parcels, such as subdivison of property, it is time to do a general update of the zoning maps. Zoning map amendments passed by City Council since 2004 (not included in the official 2005 zoning maps) are:
  - o AIC Forest, LLC Property Annexation (R-19-04 Amended)
  - Bowen Property Annexation (R-23-04 Revised)
  - Lonergan Bus Company Property Rezoning (O-31-04)
  - 1244 and 1248 Tyler Ave Rezoning (O-38-04)

- The Mixed Use Height Districts (O-11-05)
- Rodgers Property Zoning (O-13-05)
- Katherine Property Zoning (O-16-05)
- The Eastport Gateway Overlay District (O-30-05)
- Annapolis Neck Zoning (O-38-05)
- Hyatt Property at Marda Ln. and Forest Dr. (O-23-06)
- 1321 Forest Drive/Lowry's Site (O-18-09)
- o 214 Duke of Gloucester (O-67-09)

## **Documentation of Changes to Individual Parcels**

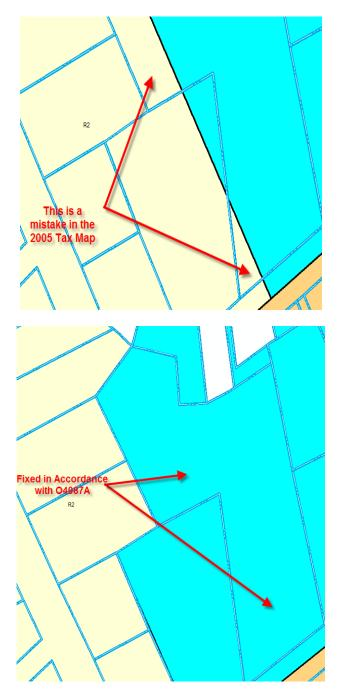
As the Department of Planning and Zoning and the GIS Coordinator compiled lists of needed adjustments for individual parcels, they sorted the changes and corrections into two general categories.

**First category of changes: Less than 5–foot shift in the mapped zoning line.** In this category, the increased mapping accuracy now possible with digital GIS mapping technology revealed discrepancies between parcel lines and mapped zoning lines. If there was less than 5' of difference between a parcel line and a zoning line and otherwise a general match, the zoning line was shifted over to line up precisely with the parcel line. These changes are not visible to the naked eye on the paper maps when printed at the 200 foot scale level. Example:

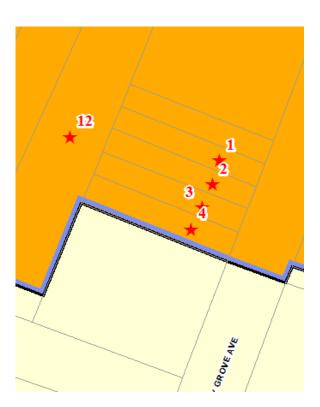


Second category of changes: Zoning line corrections greater than 5 feet, corroborated with prior ordinances or tax maps: Any adjustment in line location greater than 5 feet is shown on the attached map (Appendix A) and listed individually in the attached table (Appendix B), with a reference to the ordinance and/or prior tax map that showed the correct boundary.

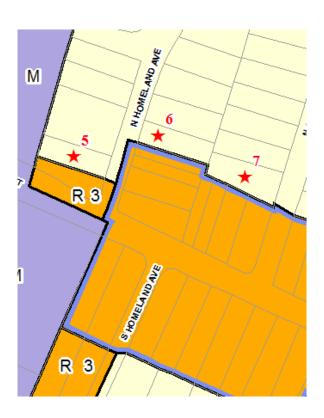
For example, in the WME zoning near Boucher Ave. in Eastport, there was a
discrepancy found in the 2005 adopted zoning maps compared to previously adopted
zoning maps. These lines were adjusted and documented to show that Ordinance O-4987A was referred to and used to correct the zoning of this area.

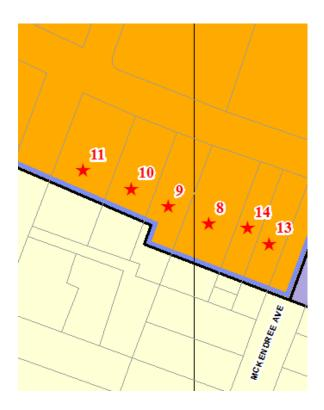


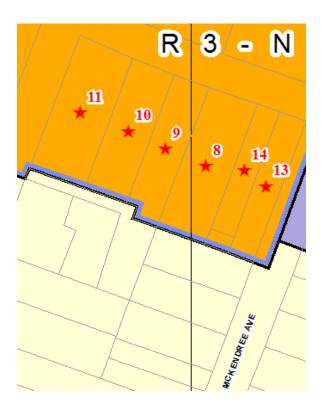


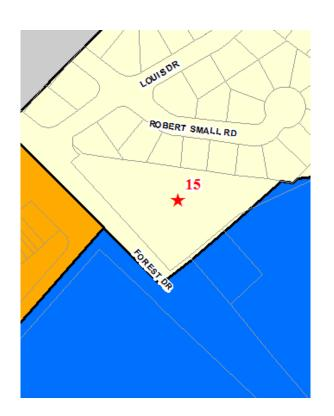


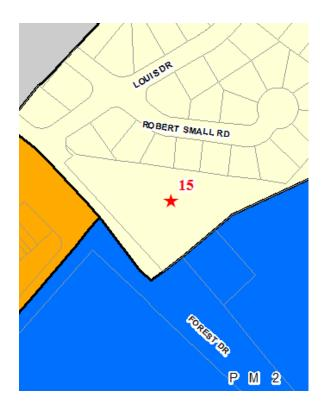


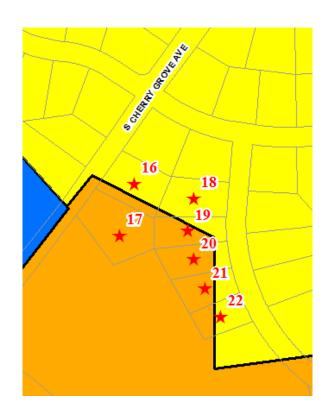


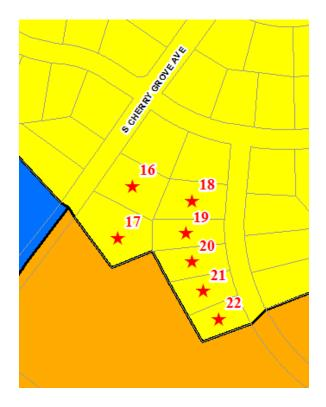


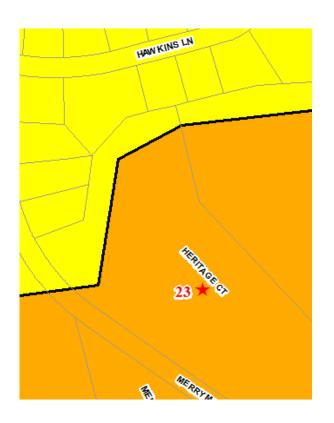


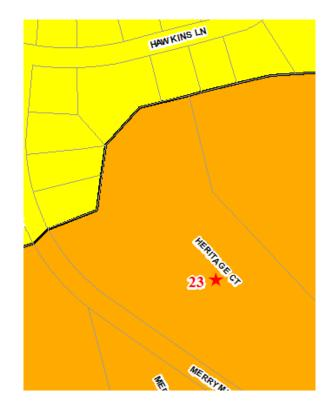


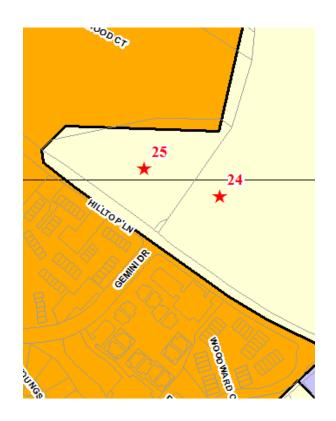


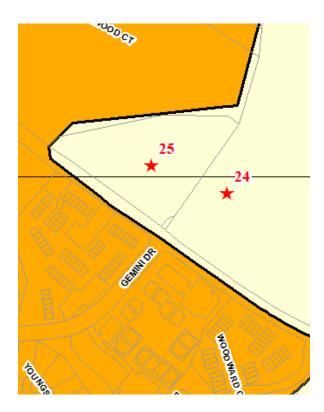




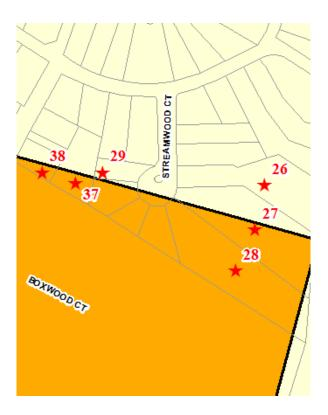


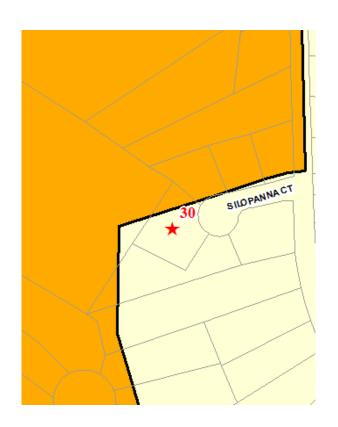


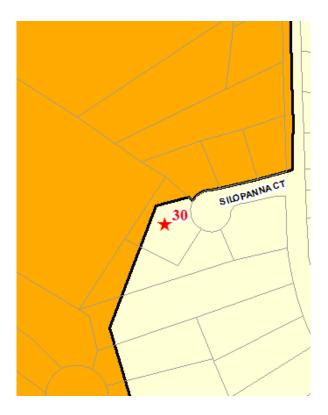


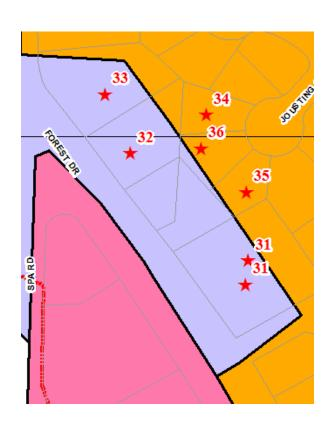


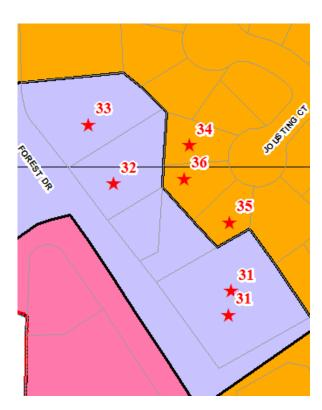




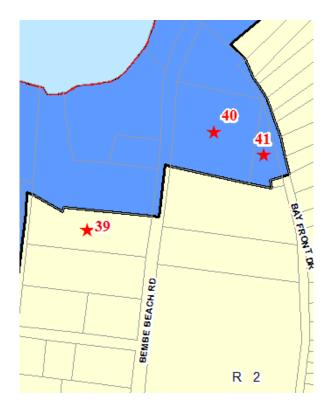


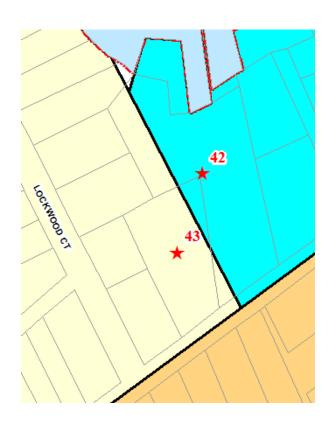


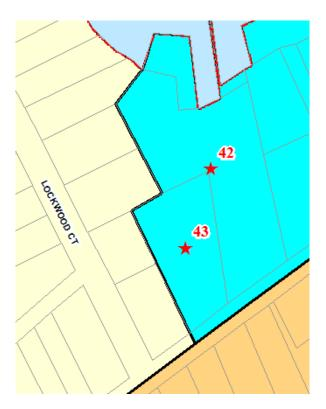


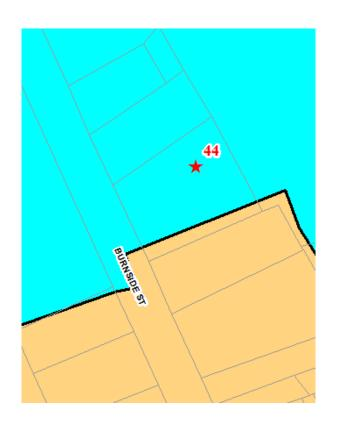


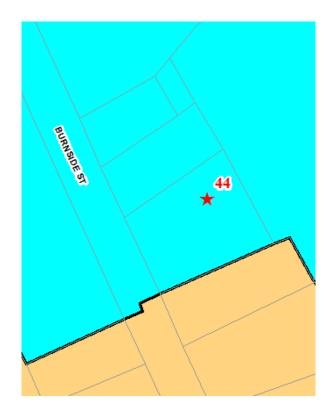


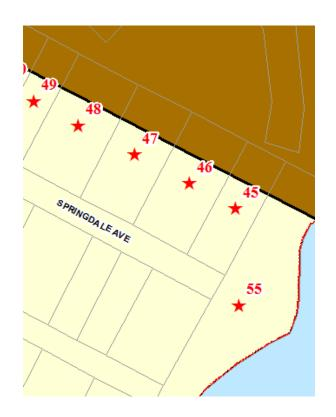


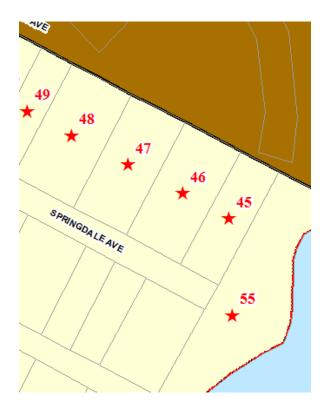


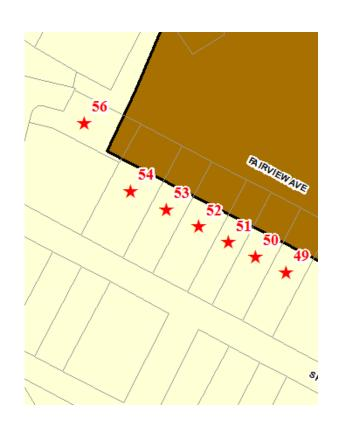


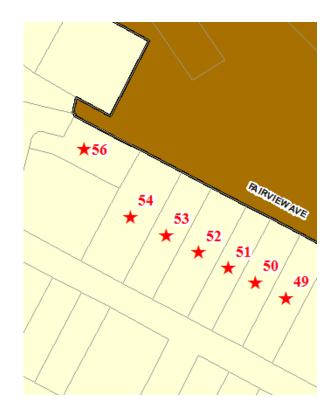












## 2015 Zoning Map Changes by Address, Appendix B

#	Мар#	Area Title			
#	Parcel ID	Change	Ordinance/ Reference		
	Address	- Grange	Old New		
	51B	Outer West St Area			
1	020600090059195	An error was made while digitizing documents for the 2005 Zoning Maps –	0-43-88A		
	8 S. Cherry Grove Ave	This parcel is now correctly zoned as all R3-NC.	Split w/ R2	All R3-NC	
2	020600090059194	An error was made while digitizing documents for the 2005 Zoning Maps –	0-43-88A		
	10 S. Cherry Grove Ave	This parcel is now correctly zoned as all R3-NC.	R2	R3-NC	
3	020600090059193	An error was made while digitizing documents for the 2005 Zoning Maps –	0-43-88A		
	12 S. Cherry Grove Ave	This parcel is now correctly zoned as all R3-NC.	R2	R3-NC	
4	020600090059192	An error was made while digitizing documents for the 2005 Zoning Maps –	0-43-88A		
	14 S. Cherry Grove Ave	This parcel is now correctly zoned as all R3-NC.	R2	R3-NC	
5	020667590012349	An error was made while digitizing documents for the 2005 Zoning Maps –	O-43-88A		
	3 N. Homeland Ave.	The parcel is now correctly zoned as all R2.	10% split w/ R3	All R2	
6	020667500835800	An error was made while digitizing documents for the 2005 Zoning Maps –	0-43-88A		
	8 N. Homeland Ave.	This parcel is now correctly zoned as all R2.	20% split w/ R3-NC	All R2	
7	020667501111600	An error was made while digitizing documents for the 2005 Zoning Maps –	0-43-88A		
	3 N. Southwood Ave.	This parcel is now correctly zoned as all R2 and now has the correct	20% split w/ R3-NC	All R2	
		address (#3 and #5 were reversed).	-		
8	020600008035800	An error was made while digitizing documents for the 2005 Zoning Maps –	0-43-88A		
	1305 West St.	This parcel is now correctly zoned as ALL R3-NC.	25% split w/ R2	All R3-NC	
9	020600001062012	An error was made while digitizing documents for the 2005 Zoning Maps –	0-43-88A		
	1309 West St.	This parcel is now correctly zoned as ALL R3-NC.	25% split w/ R2	All R3-NC	
10	020600002802500	An error was made while digitizing documents for the 2005 Zoning Maps –	0-43-88A		
	1311 West St.	This parcel is now correctly zoned as ALL R3-NC.	40% split w/ R2	All R3-NC	
11	020600002802105	An error was made while digitizing documents for the 2005 Zoning Maps –	O-43-88A		
	1313 West St	This parcel is now correctly zoned as ALL R3-NC.	50% split w/ R2	All R3-NC	
12	020600001889000	An error was made while digitizing documents for the 2005 Zoning Maps –	Correct parcel lines and O-43-88A		
	1407 West St.	The parcel line accuracy is now up to date.	50% split w/ R2	90% R3-NC	

	51C	Inner West St. and Taylor Ave. Areas		
13	020600090023839	An error was made while digitizing documents for the 2005 Zoning Maps –	O-43-88A	
	1301 West St.	This parcel is now correctly zoned as ALL R3-NC.	20% split w/ R2	All R3-NC
14	020600008276800	An error was made while digitizing documents for the 2005 Zoning Maps –	O-43-88A	
	1303 West St.	This parcel is now correctly zoned as ALL R3-NC.	20% split w/ R2	All R3-NC

Prepared by Sally Nash, Chief of Comprehensive Planning, Planning & Zoning Department of the City of Annapolis. Tel: 410-263-7949.

	51E	Aris T. Allen Blvd. and Forest Dr. Areas		
15	020600001406373	An error was made while digitizing documents for the 2005 Zoning Maps –	1993 Zoning Maps	
	1790 Forest Dr. p.0161	This parcel is now correctly zoned as ALL R2.	Split w/ PM2 on rear	All R2
16	020633001733000	An error was made while digitizing documents for the 2005 Zoning Maps –	1993 Zoning Maps	
	403 S Cherry Grove Ave	This parcel is now correctly zoned as ALL R1.	25% split w/ R3	All R1
17	020633003473215	An error was made while digitizing documents for the 2005 Zoning Maps – This parcel is now correctly zoned as ALL R1.	1993 Zoning Maps	
	405 S Cherry Grove Ave		R3	R1
18	020633008691600	An error was made while digitizing documents for the 2005 Zoning Maps –	1993 Zoning Maps	
	402 Merryman Rd	This parcel is now correctly zoned as ALL R1.	10% split w/ R3	All R1
19	020633008685000	An error was made while digitizing documents for the 2005 Zoning Maps –	1993 Zoning Maps	
	404 Merryman Rd	This parcel is now correctly zoned as ALL R1.	75% split w/ R3	All R1
20	020633001980130	An error was made while digitizing documents for the 2005 Zoning Maps –	1993 Zoni	ng Maps
	406 Merryman Rd	This parcel is now correctly zoned as ALL R1.	75% split w/ R3	All R1
21	020633006725500	An error was made while digitizing documents for the 2005 Zoning Maps –	- 1993 Zoning Maps	
	408 Merryman Rd	This parcel is now correctly zoned as ALL R1.	Split w/ R3	All R1
22	020633003742205	An error was made while digitizing documents for the 2005 Zoning Maps –	1993 Zoning Maps	
	410 Merryman Rd	This parcel is now correctly zoned as ALL R1.	25% split w/ R3	All R1
23	Condominiums	An error was made while digitizing documents for the 2005 Zoning Maps –	1993 Zoning Maps	
	Heritage Ct p.1874	This parcel is now correctly zoned as ALL R3.	10% split w/ R1	All R3

	51F	Hilltop Ln. and Spa Rd. Areas		
24	020600001407402	An error was made while digitizing documents for the 2005 Zoning Maps	1993 Zoning Maps R3/R2 lines shifted	
	Hilltop Ln. p.0015	The R2 and R3 lines are now correct.		
25	020600009176520	An error was made while digitizing documents for the 2005 Zoning Maps	1993 Zoning Maps R3/R2 lines shifted	
	351 Hilltop Ln. p.2112	The R2 and R3 lines are now correct.		
26	020682890035114	An error was made while digitizing documents for the 2005 Zoning Maps.—	1993 Zoning Maps	
	4 Streamwood Ct.	The parcel is now all R2.	50% split w/ R3	All R2
27	020682890035112	An error was made while digitizing documents for the 2005 Zoning Maps	1993 Zoning Maps	
	5 Streamwood Ct.	The parcel is now split R2 and R3.	All R3	Split R2 and R3
28	020682890035111	An error was made while digitizing documents for the 2005 Zoning Maps	1993 Zoning Maps	
	6 Streamwood Ct.	The parcel is now split R2 and R3.	All R3	Split R2 and R3
29	020682890045865	An error was made while digitizing documents for the 2005 Zoning Maps	1993 Zoning Maps	
	10 Streamwood Ct.	The parcel is now zoned as ALL R2.	Split	All R2
30	020682990084117	An error was made while digitizing documents for the 2005 Zoning Maps	1993 Zoning Maps	
	4 Silopanna Ct.	The R2 and R3 lines are now correct.	R3 and R2 lines shifted	
31	020600090086067	There was an error in original drafting of ordinance O-27-76.	O-27-76	
	020600002725207	The parcel is now correctly shown as ALL P.		
	1606 Forest Dr.	See Map 51I for overflow	Shown w/ R3	All P
32	020600005293409	There was an error in original drafting of ordinance O-27-76.	O-27-76	
	1614 Forest Dr.	The parcel is now correctly shown as ALL P.	Shown w/ R3	All P
33	020600005293408	There was an error in original drafting of ordinance O-27-76.	O-27-76	
	1616 Forest Dr.	The parcel is now correctly shown as ALL P.	Shown w/ R3	All P
34	020652590019842	There was an error in original drafting of ordinance O-27-76.	O-27-76	
	1405 Jousting Ct.	The parcel is now correctly shown as ALL R3.	Shown w/ P	All R3
35	020652590019845	There was an error in original drafting of ordinance O-27-76.	O-27-76	
	1406 Jousting Ct.	The parcel is now correctly shown as ALL R3.	Shown w/ P	All R3
36	020652590019843	There was an error in original drafting of ordinance O-27-76.	O-27-76	
	1407 Jousting Ct.	The parcel is now correctly shown as ALL R3.	Shown w/ P	All R3
37	020682990004155	An error was made while digitizing documents for the 2005 Zoning Maps.	1993 Zoning Maps	
	105 Boxwood Rd		70% R2 and 30%R3	75% R2 25% R3
38	020682990004156	An error was made while digitizing documents for the 2005 Zoning Maps	1993 Zoning Maps	
	107 Boxwood Rd		45% R2 and 65%R3	50% split R2/R3

	52D	Eastport and Bembe Beach Peninsula Areas		
39	020600090026340	An error was made while digitizing documents for the 2005 Zoning	0-49-87A and 0-49-87	
	7038 Bembe Beach Rd.	Maps. – The parcel is now zoned as ALL R2.	Split w/ WMI	All R2
40	020600090013685	An error was made while digitizing documents for the 2005 Zoning Maps  — The parcel is now zoned as ALL WMI.	0-49-87A and 0-49-87	
	Bembe Beach Rd. p.2469		Split w/ R2	All WMI
41	020600090215947	An error was made while digitizing documents for the 2005 Zoning Maps  — The parcel is now zoned as ALL WMI.	0-49-87A and 0-49-87	
	Bay Front Dr. p.2455		Split w/ R2	All WMI
42	020600007040600	An error was made while digitizing documents for the 2005 Zoning Maps. – The parcel is now zoned as ALL WME.	0-49-87A and 0-49-87	
	808 Boucher Ave.		Split w/ R2	All WME
43	020600007682000	An error was made while digitizing documents for the 2005 Zoning	0-49-87A and 0-49-87	
	814 Boucher Ave.	Maps. – The parcel is now zoned as ALL WME.	Split w/ R2	All WME
44	020600005962100	An error was made while digitizing documents for the 2005 Zoning	0-49-87A and 0-49-87	
	309 Burnside Ave.	Maps. – The parcel is now zoned as ALL WME.	Split w/ R2-NC	All WME

	52G	Bay Ridge Ave. and Edgewood Rd. Areas		
45	020600003047800	An error was made while digitizing documents for the 2005 Zoning Maps	1993 Zoning Maps	
	700 Springdale Ave.	- The parcel is now correctly zoned as ALL R2.	20% split w/ R4	All R2
46	020600009006200	An error was made while digitizing documents for the 2005 Zoning Maps	1993 Zoning Maps	
	706 Springdale Ave.	- The parcel is now correctly zoned as ALL R2.	20% split w/ R4	All R2
47	020600003200160	An error was made while digitizing documents for the 2005 Zoning Maps	1993 Zoning Maps	
	708 Springdale Ave.	- The parcel is now correctly zoned as ALL R2.	20% split w/ R4	All R2
48	020600005398400	An error was made while digitizing documents for the 2005 Zoning Maps	1993 Zoning Maps	
	710 Springdale Ave.	- The parcel is now correctly zoned as ALL R2.	20% split w/ R4	All R2
49	020600090230641	An error was made while digitizing documents for the 2005 Zoning Maps	s 1993 Zoning Maps	
	714 Springdale Ave.	<ul> <li>The parcel is now correctly zoned as ALL R2.</li> </ul>	20% split w/ R4	All R2
50	020600002402400	An error was made while digitizing documents for the 2005 Zoning Maps	1993 Zoning	Maps
	716 Springdale Ave.	<ul> <li>The parcel is now correctly zoned as ALL R2.</li> </ul>	20% split w/ R4	All R2
51	020600090221056	An error was made while digitizing documents for the 2005 Zoning Maps	1993 Zoning Maps	
	718 Springdale Ave.	- The parcel is now correctly zoned as ALL R2.	20% split w/ R4	All R2
52	020600007120400	An error was made while digitizing documents for the 2005 Zoning Maps	1993 Zoning Maps	
	720 Springdale Ave.	<ul> <li>The parcel is now correctly zoned as ALL R2.</li> </ul>	20% split w/ R4	All R2
53	020600090221055	An error was made while digitizing documents for the 2005 Zoning Maps	1993 Zoning Maps	
	722 Springdale Ave.	- The parcel is now correctly zoned as ALL R2.	20% split w/ R4	All R2
54	020600004939200	An error was made while digitizing documents for the 2005 Zoning Maps	1993 Zoning Maps	
	728 Springdale Ave.	<ul> <li>The parcel is now correctly zoned as ALL R2.</li> </ul>	20% split w/ R4	All R2
55	020600006094900	An error was made while digitizing documents for the 2005 Zoning Maps	1993 Zoning Maps	
	Springdale Ave. p.0206	- The parcel is now correctly zoned as ALL R2.	20% split w/ R4 All R2	
56	020600090007688	An error was made while digitizing documents for the 2005 Zoning Maps	1993 Zoning Maps	
	790 Parkwoood Ave.	- The parcel is now correctly zoned as ALL R2.	20% split w/ R4	All R2