
Forest Drive and Eastport Sector Study

> February 21, 2019 City Council Worksession

What is this Sector Study?

- »Establishes policy and provides guidance
- »Looks at how to enhance and better utilize existing assets
- »Considers traffic, environment, overdevelopment, and other community needs
- »Looks at the Forest (Drive) through the trees








Why plan for the future?



What is the Forest Drive Corridor?

»Suburban Sprawl



What do we want the Forest Drive Corridor to be?

»Suburban Sprawl

»Expressway from the Annapolis Neck to Washington D.C.



What do we want the Forest Drive Corridor to be?

A complete street where people can live, work, and play.



Balancing different priorities





Origin

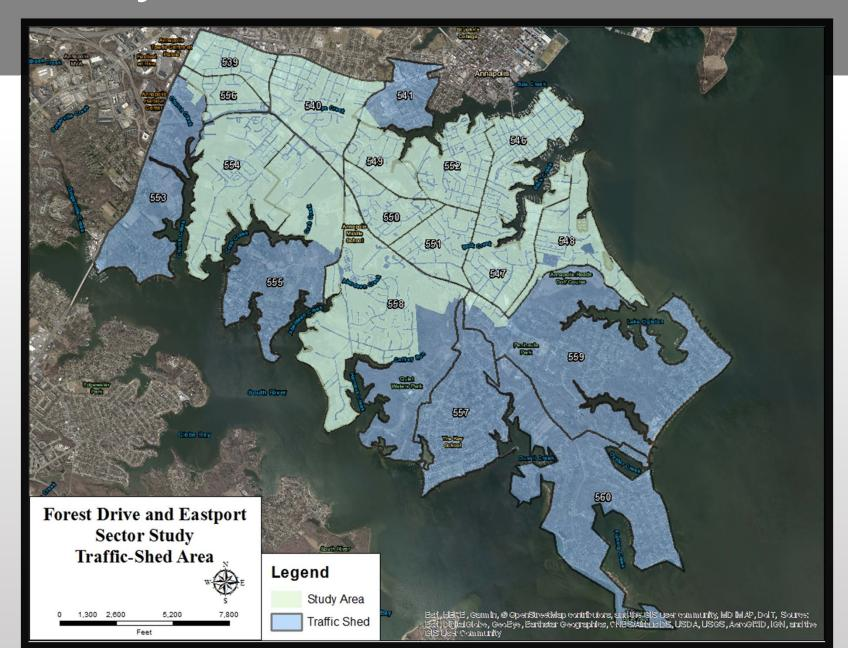
Ρ

Why is this policy document being adopted as an amendment to the 2009 Comprehensive

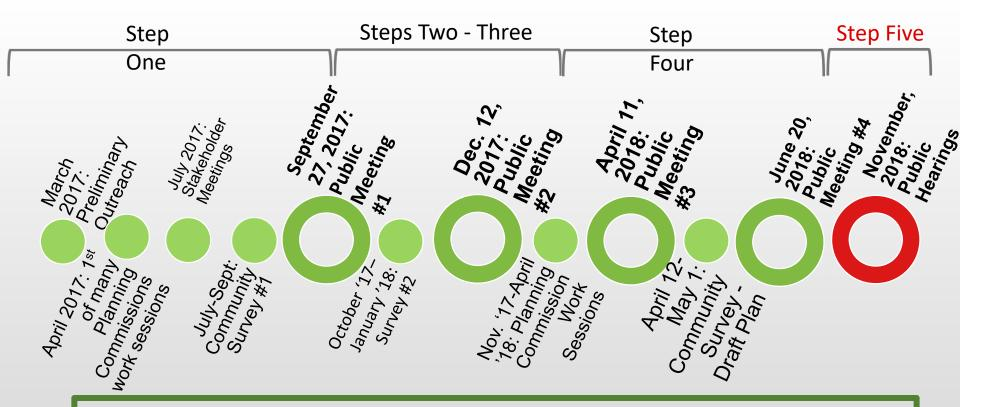


an?	< Previous	Next >
all:	Md. LAND USE Code Ann. § 3-204	
	Copy Citation	
	Current through 2018 Regular Session and legislation effective January 1, 2019.	
	Annotated Code of Maryland > LAND USE > DIVISION I. SINGLE-JURISDICTION PLANNING AND ZONING. > TITLE 3. COMPREHENSIVE PLAN. > SUBTITLE 2. DEVELOPMENT AND ADOPTION.	
	§ 3-204. Plan adoption, modification, remand, disapproval; public hearings.	
	(a) In general Each local jurisdiction shall adopt a plan that includes:	
	(1) the elements required under Subtitle 1 of this title; and	
	(2) the visions set forth in § 1-201 of this article.	
	(b) Adoption of regulations	
	(1) Excent as provided in paragraph (2) of this subsection, only a legislative body that has adopted a plan may adopt regulations	-

Study Area



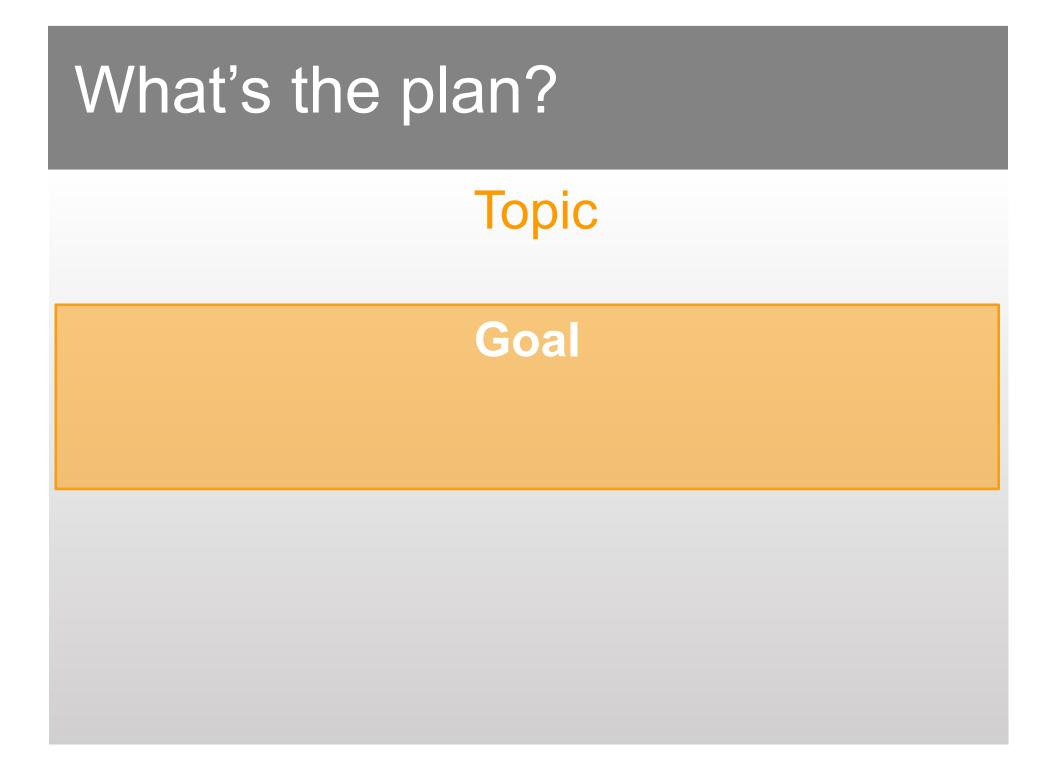
Outreach and Engagement



39 Public Outreach Opportunities

18 Meetings with Community Groups, Boards and Commissions, other stakeholders

- 13 Meetings with Planning Commission
- 5 Open Houses/Public Presentations
- 3 Community Surveys (with over 1,000 participants)







How do we achieve the goal?

Solution (or Strategy):

An approach or policy to help implement the goal

Action:

How the approach or policy is implemented

Goal

Land Use and Design/Community Character

Transform and enhance character by balancing the small changes such as adding streetscape elements with the larger changes in community character and development patterns.

Phased Implementation Action Plan

Solution:

Community Character recommendations

Street Design Standards

Action:

Develop Community Character | Planning & Zoning | Near-term

New City Street Design Standards/Typologies | Public Works | Nearterm

Community Character



Does Not

Does

Encourage investment in the corridor while enhancing the quality of life

Change zoning to allow for increased development density

Not

Does

Inform future rezoning under the upcoming comprehensive plan

Goal

Zoning and Approval Process

Modernize and simplify zoning regulations in this sector to ensure new development establishes a balance of land use patterns consisting of interconnected neighborhood destinations and pedestrian-scaled design.

Phased Implementation Action Plan

Solution:

Updated zoning maps and text/design guidelines

Prototype standards for residential and commercial street sections Action:

Undertake a comprehensive zoning map change process for the sector | Planning & Zoning | Near-term

Continue to refine community character designations and update the zoning code. | Planning & Zoning | Nearterm

Goal

Mobility: Vehicular and Transit

Formalize inter-jurisdictional cooperation with the mission of having shared design guidelines, complete streets development, public transit improvements, and investments in new technology that helps improve road capacity.

Phased Implementation Action Plan

Solution:

Revised traffic study procedures and adequate public facility requirements

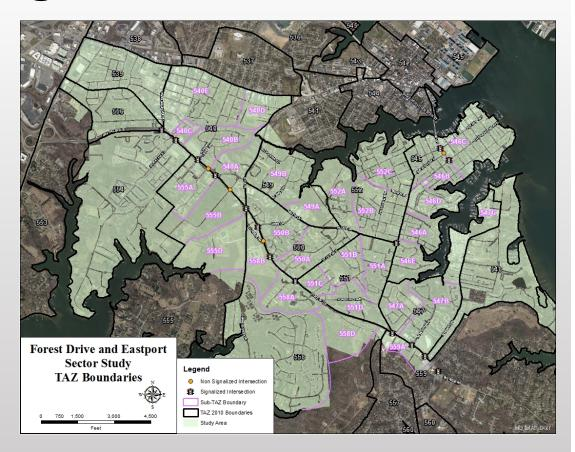
Complete street standards

Action:

Develop and adopt amendments to the City's transportation APFO and the Traffic Impact Analysis Guidelines to assume a multimodal, complete street approach to traffic analysis. Coordinate with the County. | Planning & Zoning | Near-term

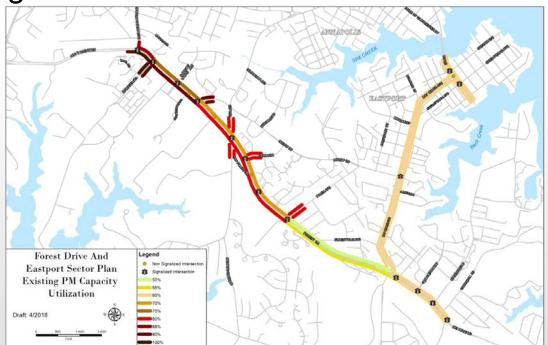
Traffic Modeling

»Synchro/SimTraffic model »Refined BMC regional model



Traffic Conditions Analysis

- » Forest Dr. flows well during non-peak hours on a typical weekday
- » Several intersections at West end are at or near capacity during AM/PM peak
- » Eastport street network needs management improvements to better accommodate left turns



- » Capacity available in East end of corridor
- » Capacity available in non-peak direction

Goal

Mobility: Bike and Pedestrian

Promote a shift from auto-oriented development to multimodal development by investing in strategic upgrades to the pedestrian and bicycle networks.

Phased Implementation Action Plan

Solution:

Prioritized investments in bike and pedestrian infrastructure improvements

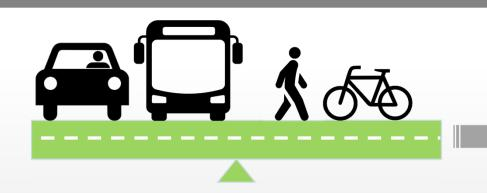
Improvements at intersections and gaps in network

Safe school walking routes and private school bus service

Action:

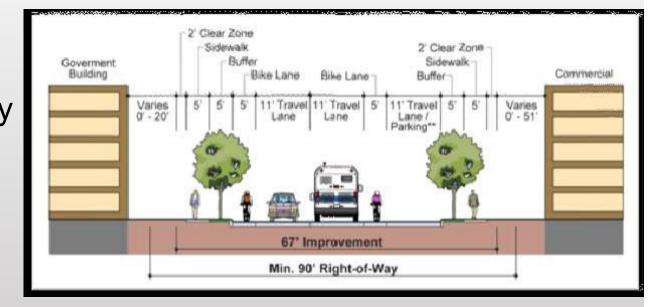
Develop a budget funding program for near-, mid-, and long-term sector improvements projects such as: a. Bike and Pedestrian Improvement b. Smart city traffic signal conversions c. Road Projects d. Selected Street Edge Pocket Parks | Planning & Zoning and Public Works | Mid-term

Complete Streets Strategy



Balanced service and comfort

Promotes: »Placemaking »Improved community character »Contextual design with abutting land uses



Complete Streets

 Image: State of the state o

Does

Does

Not

Remove or severely constrain the ability to drive from place to place

Not

Does

Does

Enhance the ability to travel by other modes safely and comfortably

Serve the needs of everyone regardless of background and ability Ignore the needs of traditional road users – i.e. commuters, commercial vehicles

Goal

Greening of Annapolis/Environment Work with new development, private property owners, and conservancy organizations to link existing green spaces together and create a functional greenway.

Phased Implementation Action Plan

Solution:

Greenway Plan

Green street design standards for retrofitting streets

Action:

Incorporate concepts for a City Greenway into the upcoming Comprehensive Plan update, coordinate with County Green Infrastructure Plans and the Annapolis Conservancy Board | OEP and Planning and Zoning | Near-Term

Goal

Vibrant Economy

Expand the City's tax base while also protecting and enhancing community character by setting and reaching measurable goals.

Phased Implementation Action Plan

Solution:

Implement *Economic Development Plan* strategy

> Tax base goals – set, monitor, report

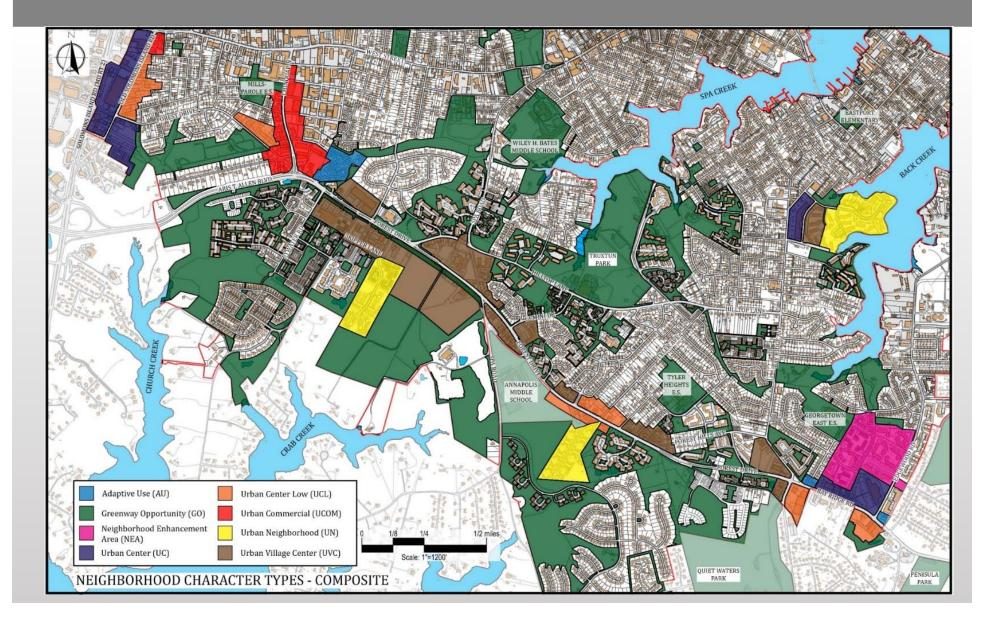
Placemaking



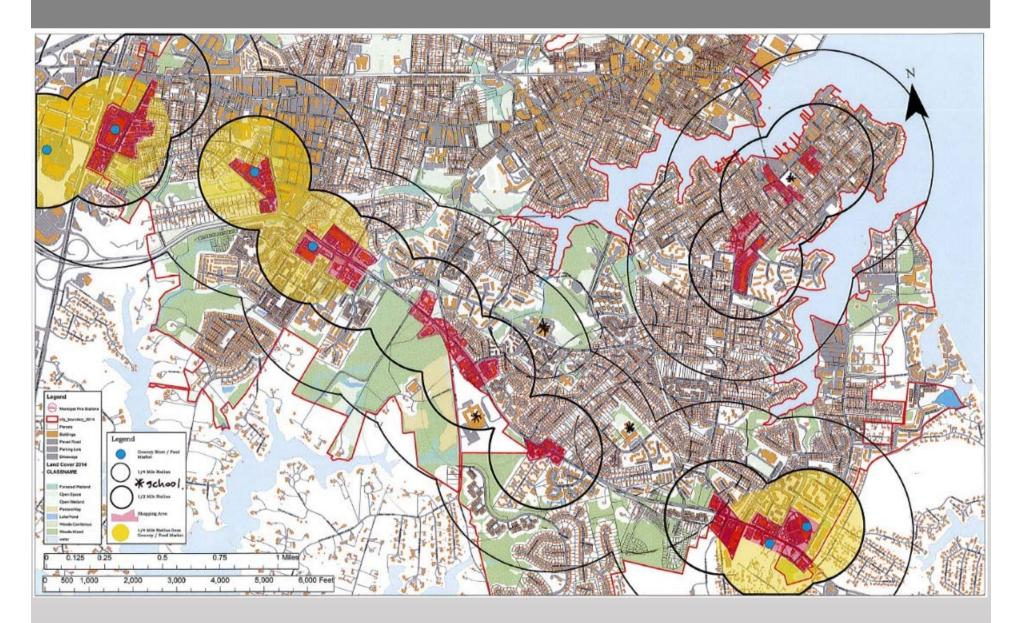
Continue to refine community character designations and update the zoning code as needed | Planning & Zoning | Near Term

Partner with Greenscape, SOFO, the ECA, the EBA, other HOAs, corridor schools, and centers of worship to beautify the corridor and properties along it. | City and Anne Arundel County | Near Term

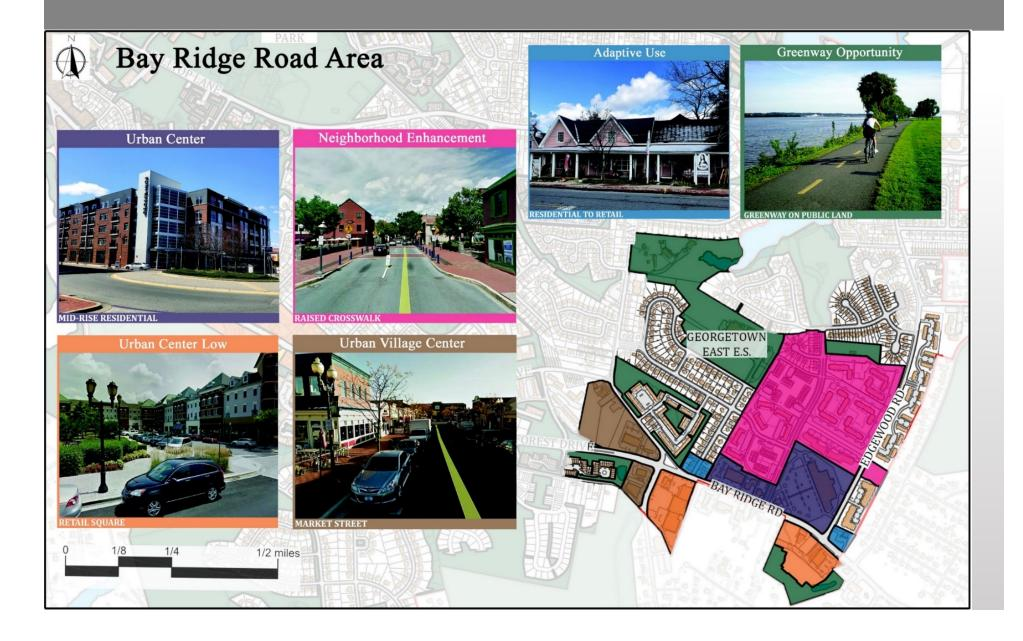
Community Character Map



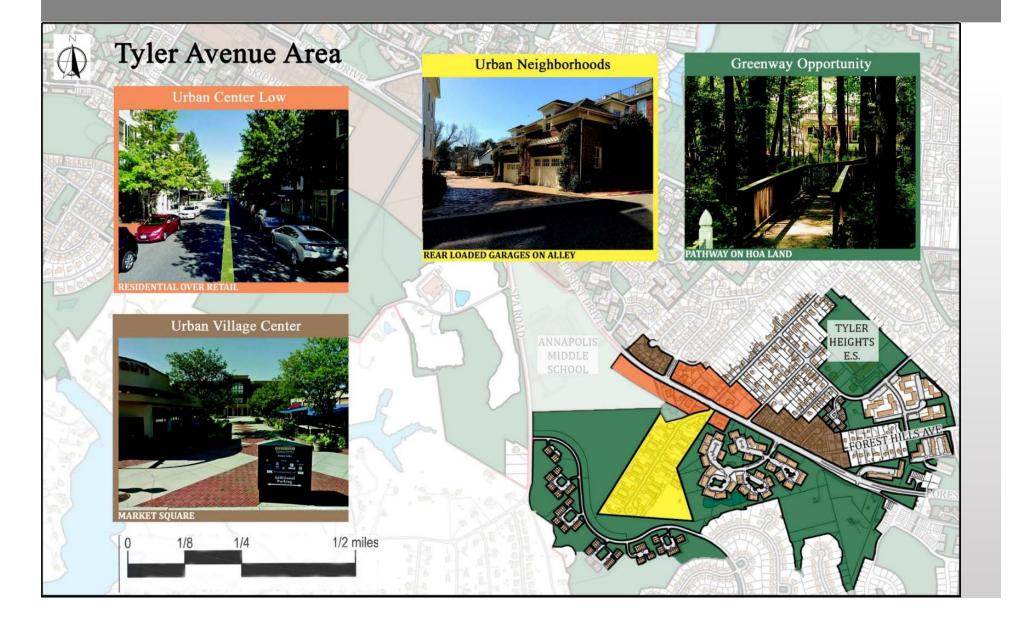
Existing Neighborhoods and Nodes



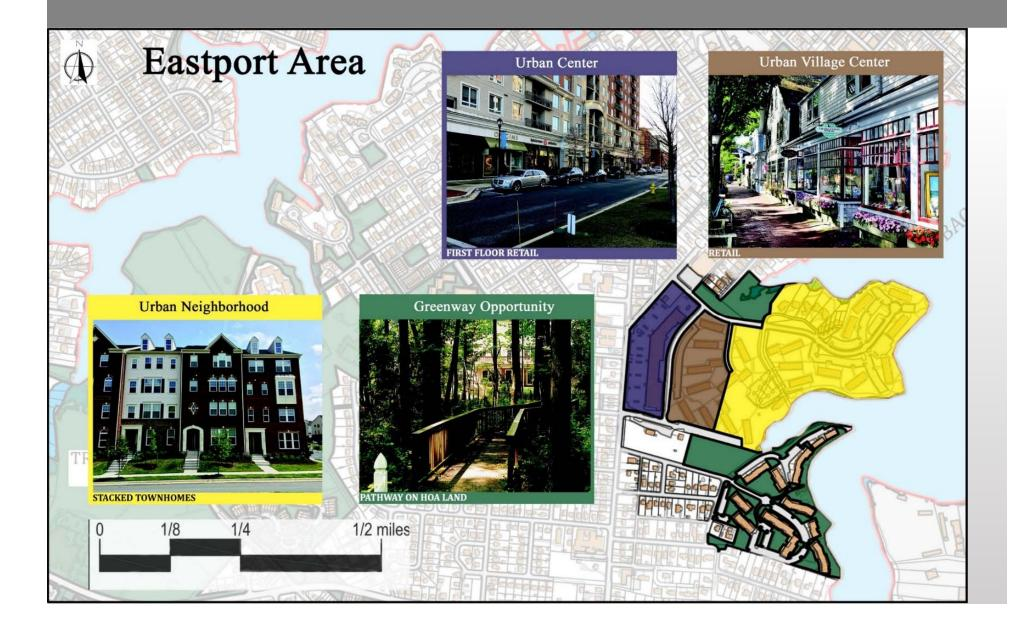
Bay Ridge Road Character



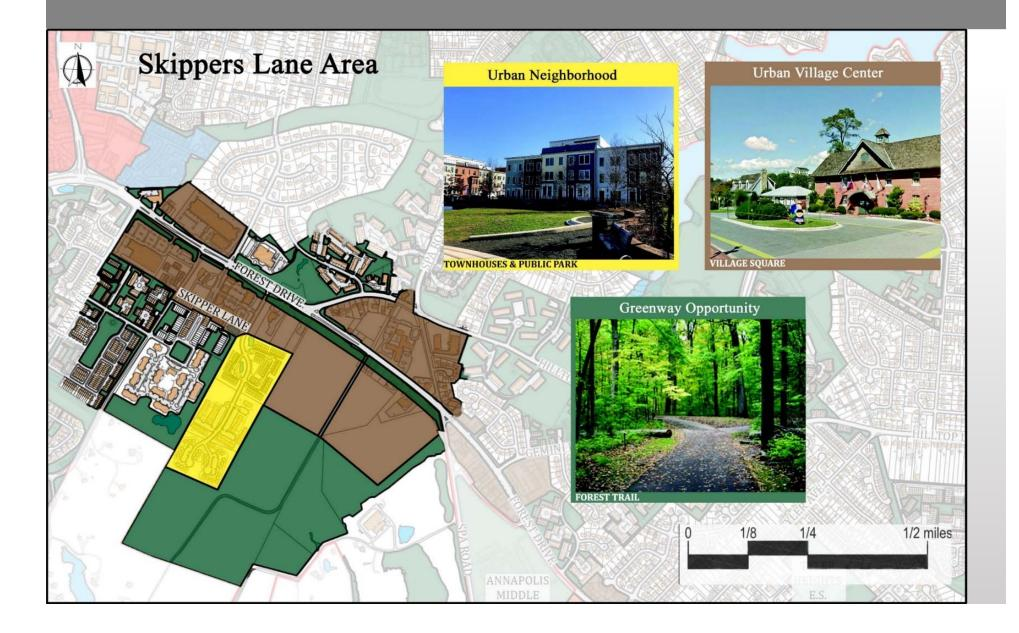
Tyler Avenue Character



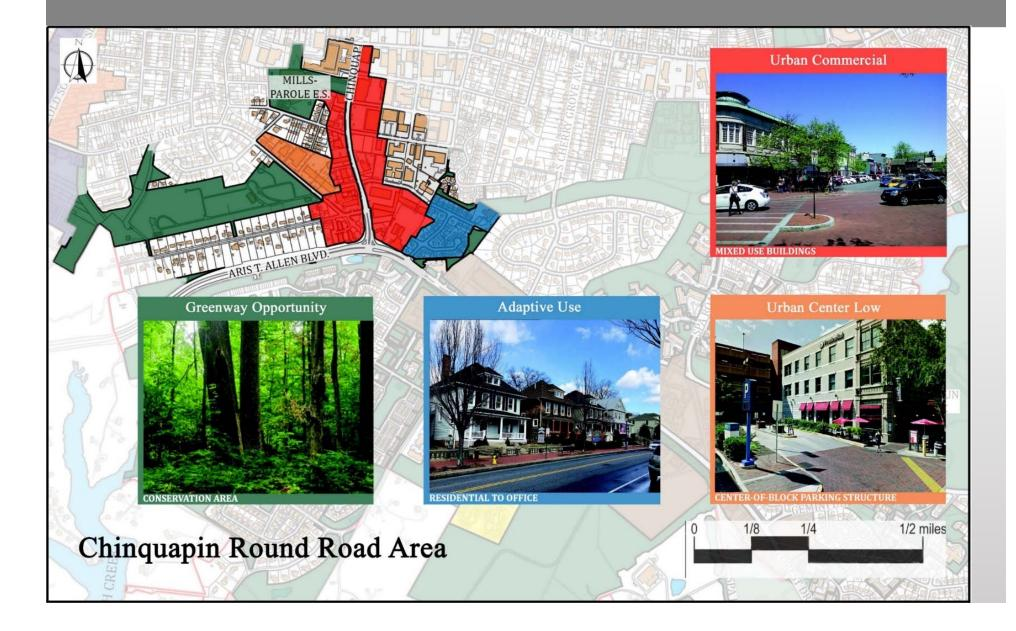
Eastport Character



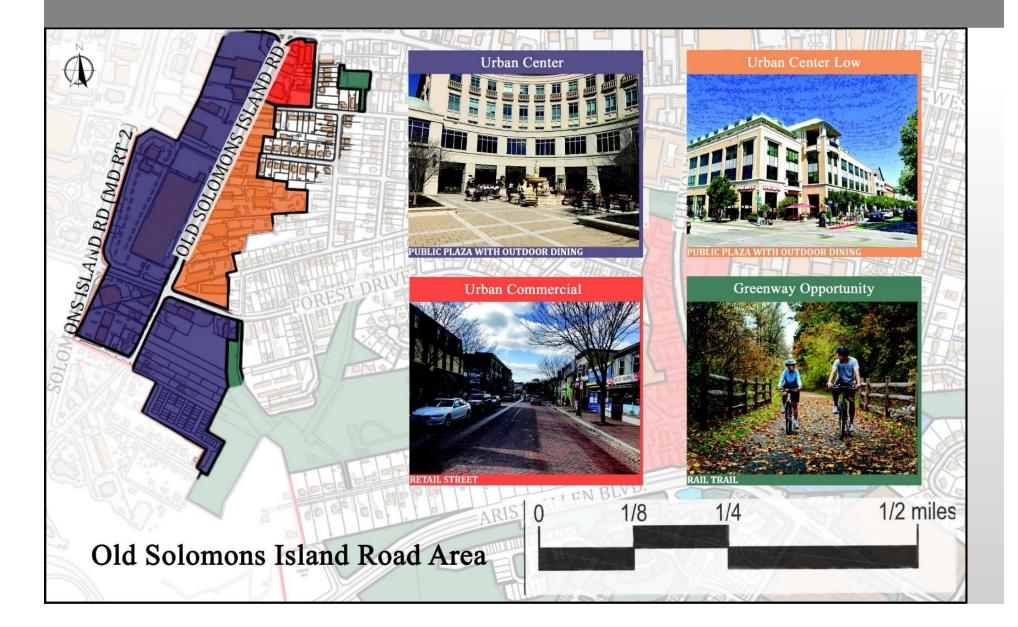
Skippers Lane Character

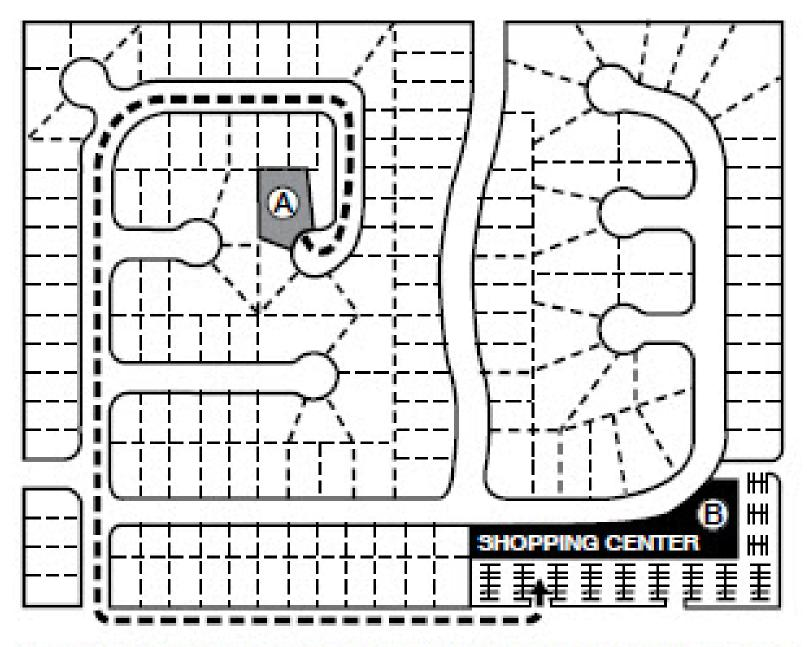


Chinquapin Round Road Character

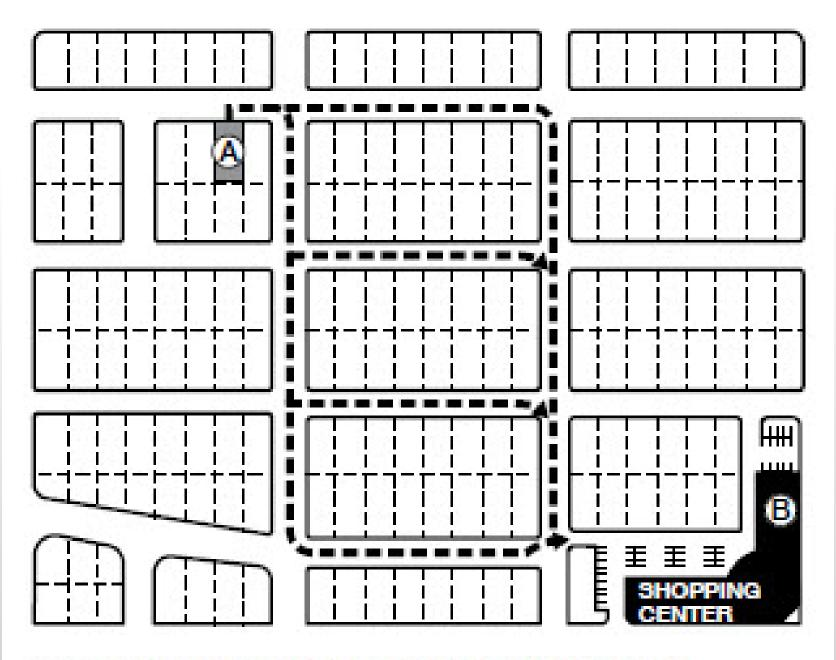


Old Solomon's Island Road Character



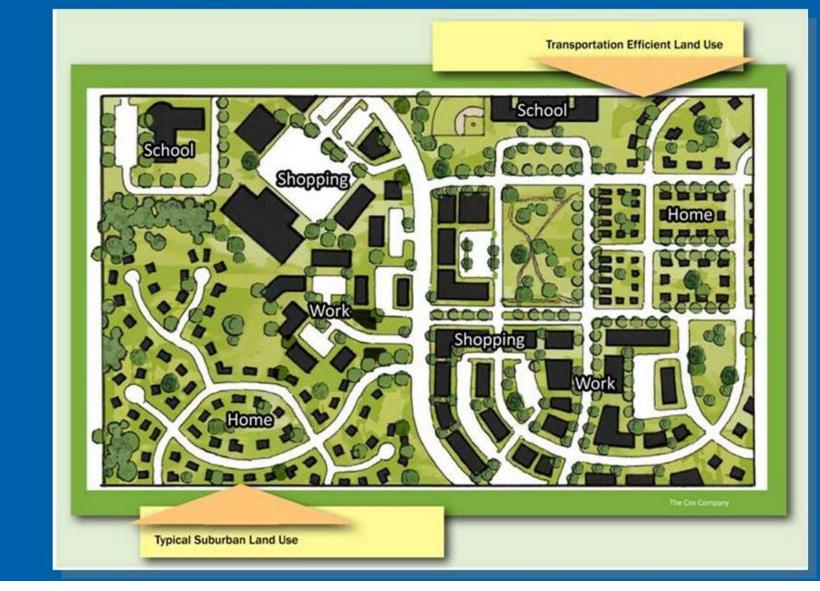


(A) Conventional suburban hierarchical network.



(B) Traditional urban connected network.

Suburban vs. Traditional Neighborhood Design



https://images.slideplayer.com/15/4649369/slides/slide_6.jpg

Planning Commission Action

The Planning Commission held a public hearing on Nov. 1 and recommended approval of the plan with five amendments:

- 1. Add a map that shows specific prospective pedestrian and bicycle
- 2. Recommend that City Council create an escrow fund for roadway improvements.
- 3. Change proposed community character designation in Eastport from Urban Center to Urban Center Low.
- 4. Identify the highest priority budget items from the sector study and get started in the budgeting processes.
- 5. Staff should incorporate State and County comments as appropriate.

Measure what you value





LOS F A VMT SAMIOSE



Thank you

Pete Gutwald pgutwald@annapolis.gov Sally Nash snash@annapolis.gov Eric Borchers ekborchers@annapolis.gov