

# City of Annapolis DEPARTMENT OF PLANNING AND ZONING

145 Gorman Street, 3rd Floor, Annapolis, Maryland 21401 Annapolis 410-260-2200 • FAX 410-263-1129 • TDD 410-263-7943

April 27, 2021

### MEMORANDUM

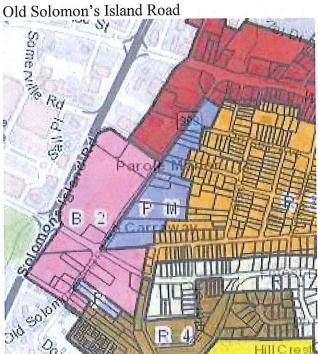
**Planning Commission** To: Sally Nash, Ph.D., AICP, Director of Planning and Zoning From: Ordinance O-8-21 (ZTA2021-006) -- Dwellings above nonresidential uses in Re: the PM District the purpose of allowing dwellings above the ground floor of nonresidential uses in the PM zoning district; and matters generally relating to regulation of such dwellings. 0-8-21 Encl:

Purpose

The proposed ordinance would allow dwellings above the ground floor of a nonresidential use in the Professional Mixed Office (PM) district. Per City Code Section 21.44.020, the PM District is "designed to serve as a transitional zone reducing commercial/ office impact on adjoining residential neighborhoods." The use, "Dwellings above the ground floor of nonresidential uses" is appropriate in this district and it was recommended that it be added in the PM District in the West Annapolis Sector Study (2015) as well as the draft Upper West Street Sector Study.

#### Analysis

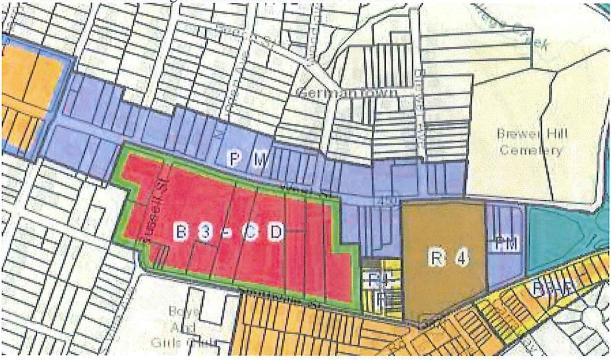
PM is present in Wards 2 and 3 as shown below:



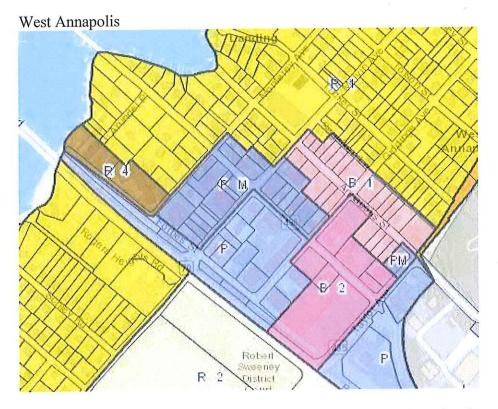
Planning Commission Ordinance O-8-21 May 6, 2021 Meeting Page 2



West Street between Westgate Circle and McKendree Avenue



Planning Commission Ordinance O-8-21 May 6, 2021 Meeting Page 3



The PM District is being analyzed as part of the Comprehensive Planning process and it is expected that this district will be combined with a similar lower intensity mixed use zone. Currently, the lot width for a business in the PM district is 65 feet. A preliminary analysis of existing PM Districts shows that less than half of parcels in the PM District are conforming to this bulk regulation. Due to this large degree of nonconformity, it is a flawed standard. Given the remaining robust setback requirements in this zoning district, and due to the variability of existing front yard widths, the bulk regulation for width is not needed.

Additionally in this ordinance, bulk regulations are added for the proposed use "Dwellings above the ground floor of nonresidential uses," however, the standards refer to the business establishment, as by definition, the dwellings will be above these uses.

#### Recommendation

The Department of Planning and Zoning recommends approval of this ordinance

Report Prepared by

Serle 1

Sally Nash, Ph.D., AICP Director of Planning and Zoning

O-8-21 Page 1

1	Title							
2	Dwelli	ings above nonresidential uses in the	e PM Dis	trict – Fo	or the pu	rpose of o	creating standards	
3	for dwellings permitted above the ground floor of nonresidential uses in the PM zoning district;							
4		atters generally relating to regulation					C A	
5	Body			U				
6		CITY CO	DUNCIL	OF THE	]			
				-	-			
7 8		Lity i	of Ann	apolis				
9		Ore	dinance 8	8-21				
10		· / · · ·		n				
11		Introduced	e e					
12		Co-sponsored by:	Alderm	an Schan	delmeie	r		
13								
14	Refer							
15	Plann	ing Commission						
16	Rules	and City Government Committee						
17								
18	AN O	RDINANCE concerning						
19								
20		Dwellings above nonre	sidential	uses in th	he PM I	District		
21								
22	FOR	the purpose of allowing dwellings ab	ove the g	round flo	or of not	nresident	ial uses in the PM	
23		zoning district; and matters generally	relating	to regula	tion of s	uch dwel	lings.	
24			-	-			-	
25	BY	repealing and reenacting with amend	lments the	e followin	ng portio	ons of the	Code of the City	
26		of Annapolis, 2021 Edition			01		•	
27		21.48.030						
28	21.50.250							
29								
30	SECT	ION I: BE IT ESTABLISHED A	ND OR	DAINED	BY T	HE AND	NAPOLIS CITY	
31		<b>CIL</b> that the Code of the City of Ann						
32								
33 34	TITL	E 21 – PLANNING AND ZONING						
35	Chapt	er 21.48 – Use Tables						
36		1 21.48.030 - Table of Uses—Office and	l Mixed U	se Zoning	District	s.		
37					,			
38	P =	= Permitted Use; S = Special Exception Use;	-Std = Use	Subject to S	Standards	(Chapter 2	1.64); $A = Accessory$	
39	Use; Blank = Not Permitted							
40	A use, including a special exception use, that is not normally permissible as a permitted use or use subject to							
41	standards in a zoning district may be permitted in that district as a planned development use pursuant to Section							
42 43								
75		portant. The notes at the end of the table al		District	District	District	1.	
	Uses		District P	MX	PM	C2P		

Р

P

Dwellings above the ground floor of nonresidential uses

4 5 6

1

2

3

No other changes are made.

- 7 Footnotes:
- If the principal use with which the drive-thru facility is associated is a special exception use,
   then the drive-thru facility requires special exception approval.
- $^{2}$  The following apply only to the uses specified: in the MX-1 area only, in planned
- 11 developments with a minimum lot size of five acres, "accessory structures" such as clock towers
- 12 attached to office and/or retail structures and "theaters, indoor" shall not exceed one hundred feet
- in height. See the bulk regulations table in Section 21.50.260.
- 14 Table Notes:
- 15 The following regulations apply to all uses in the MX District:
- 16 1. Buildings in excess of forty-six feet, but less than fifty-five feet in height are subject to the
- 17 following:
- 18 a. Either twenty-five percent of the gross floor area shall be designed for retail uses, or
- 19 residential uses, or a combination of retail and residential uses, alternatively, the entire ground
- 20 level front façade shall be designed for retail uses, exclusive of: (i) not more than one driveway,
- 21 which shall not be greater than thirty-three feet wide, required for access to parking; (ii) space
- required for a lobby and space required for access to upper floor uses. Retail use along the front
- 23 façade shall have a minimum height of twelve feet and a minimum depth of twenty-five feet;
- b. If surface parking is located on the zoning lot, it shall be located at the rear of the zoning lot
- and new structures shall be located at the front of the zoning lot. If surface parking is located
- 26 adjacent to single-family residential use, dense plantings shall be installed and maintained on the
- 27 zoning lot to provide an effective screen; and
- c. Any adverse impacts on critical lane levels of service at adjoining intersections shall bemitigated by the applicant.
- 30 2. Buildings in excess of forty-six feet, but less than sixty-five feet in height require special
- 31 exception approval except as provided in note No. 1 above.
- 32 3. Uses and combinations of uses located on zoning lots of forty thousand square feet or more require special
- 33 exception approval, unless such uses are approved as part of a planned development.
- 34

#### 35 Chapter 21.50 – Bulk Regulations Tables

### 36 Section 21.50.250 - Bulk Regulations Table PM District.

- 37 38
- Important. The notes at the end of the table are as much a part of the law as the table itself.

Permitted uses, special exception uses, and uses subject to specific standards	Density (minim um sq. ft. lot area per dwellin g unit)	Lot Dimensi ons (minimu m) Area (sq. ft. or acres)	Lot Dimensi ons (minimu m) Width (ft)	Yards (minimum) Front (ft)	Yards (minimum) Interior Side (ft)	Yards (minimum) Corner Side (ft)	Yards (minimum) Rear (ft)	Floor Area Ratio (maximum)	Height (maximum, stories and feet)	
--	---	--	---	----------------------------------	---	---	---------------------------------	----------------------------------	---	--

Business establishm ent		<mark>65</mark>	See table notes	See table notes	See table notes	30	0.75	1. Buildings with dormerless roofs with straight rafters pitched more than 20 degrees shall have a maximum cornice line of 28 feet in height and a ridgeline of 38 feet in height. 3
DWELLINGS, ABOVE THE GROUND FLOOR OF NONRESIDEN TIAL USES	1,800 PER DWELLI NG UNIT		<mark>PER THE</mark> BUSINESS ESTABLISHM ENTS	<mark>PER THE</mark> BUSINESS ESTABLISHM ENTS	<mark>PER THE</mark> BUSINESS ESTABLISHM ENTS	PER THE BUSINESS ESTABLISHM ENTS	<mark>PER THE</mark> BUSINESS ESTABLISHM ENTS	PER THE BUSINESS ESTABLISHM ENTS

1 2

3

3 4

5 6

7

No other changes are made.

8 Table Notes:

9 1 If the lot is to be subdivided, a minimum lot width of twenty-five feet per dwelling unit shall10 be provided.

REVISOR'S NOTE: In this section, the use "Dwellings above the ground floor of

nonresidential uses" is added; and the "Lot dimensions (minimum) width" for the

11 2 As specified by the decision-making body or official through the zoning decision-making

12 process set forth in Division II, Administration.

13 3 Pursuant to the procedures set forth in Chapter 21.18 of this Zoning Code, the Planning and

14 Zoning Director may permit an extension of the maximum ridgeline to forty-five feet upon

15 findings that this would achieve a roof slope more compatible with adjacent structures and

16 character. In no case shall the structure be more than three stories in height.

use "Business establishment" is stricken.

#### 17 Front yard requirements

- 18 1. The required front yard is the greater of twenty feet or the average setback of all structures
- 19 located on parcels on the same block which lie within three hundred feet of either side of the
- 20 property. If four or more lots are available for computation, the largest and smallest setbacks
- 21 may be excluded (but not one or the other).
- 22 2. Buildings fifty feet or more in width:

- 1 a. At least thirty-three percent of the building façade shall be set back thirty-five feet from the
- 2 front property line or fifteen feet from the average setback line, whichever is greater.
- b. When located on more than one lot of record, the building façade shall reflect the scale and
  massing of the property as would occur if the lots were developed individually.
- 5 3. Pursuant to the administrative adjustment procedures set forth in Chapter 21.18 of this Zoning
- 6 Code, the Planning and Zoning Director may allow the front yard setback to be established by
- 7 drawing a straight line between existing buildings on both sides of the new building.

### 8 Interior side yard requirements:

- 9 1. Buildings two stories or less: ten-foot side yard. Buildings over two stories: fifteen-foot sideyard.
- 11 2. For buildings fifty feet or more in width:
- a. Shall provide an additional one foot of side yard for each three feet the building width
   exceeds fifty feet, and
- b. At least thirty-three percent of the side building façade shall be set back an additional ten

# 15 feet from the side property line.

# 16 Corner side yard requirements:

- 17 1. The required corner side yard is the greater of:
- 18 a. Buildings two stories or less: ten feet; buildings over two stories: fifteen feet, or
- b. For buildings fifty feet or more in width: a minimum twenty-five percent of the lot width.
- 20 2. For buildings fifty feet or more in width:
- a. At least thirty-three percent of the corner side building façade shall be set back an additional
- ten feet from the corner side property line, and
- b. When located on more than one lot of record, the building façade shall reflect the scale and
- 24 massing of the property as would occur if the lots were developed individually.

# 25 Transitional Yard Requirements:

- In addition to required yards, in the following cases transitional yards are required as set forth in the following table:
- 1. When a PM zoned parcel lies adjacent to a parcel which is zoned predominantly for
- 29 residential use (sixty percent or more of the adjacent parcel is zoned for residential use), and
- 2. On parcels which are split zoned. In this case fifty percent of the transitional yard requirement
- may be provided within the residentially zoned portion of the parcel.
- 32

Situation	Required transitional yard	Additional requirements
Front yard coincides with an adjacent residential district.	Same front yard as is required in the adjacent residential district.	<ol> <li>Transitional yards may not be paved or used for parking or driveways.</li> <li>Screening such as with a wall, fence or densely planted compact plantings may be required, as determined through the site plan design review process.</li> </ol>
Interior side lot line coincides with either a side or rear lot line in an adjacent residential district.	15-foot side yard	<ol> <li>Transitional yards may not be paved or used for parking or driveways.</li> <li>Screening such as with a wall, fence or densely planted compact plantings may be required, as determined through the site plan design review process.</li> </ol>
Corner side yard coincides with an adjacent residential district.	15-foot corner side yard	<ol> <li>Transitional yards may not be paved or used for parking or driveways.</li> <li>Screening such as with a wall, fence or densely planted compact plantings may be required, as determined through the site plan design review process.</li> </ol>

Rear yard coincides with either the side or rear lot line in an adjacent residential district.	foot rear yard	<ol> <li>Transitional yards may not be paved or used for parking or driveways.</li> <li>Screening such as with a wall, fence or densely planted compact plantings may be required, as determined through the site plan design review process.</li> </ol>
--	----------------	--

SECTION II: AND BE IT FURTHER ESTABLISHED AND ORDAINED BY THE
ANNAPOLIS CITY COUNCIL that the Revisor's Notes contained in this Ordinance are not law
and may not be considered to have been enacted as a part of this Ordinance.

7	SECTION III: AND BE IT FURTHER ESTABLISHED AND ORDAINED BY THE
8	ANNAPOLIS CITY COUNCIL that this Ordinance shall take effect from the date of its passage.
9	
0	

EXPLANATION
UPPERCASE indicates matter added to existing law.
Strikethrough indicates matter stricken from existing law.
Underlining indicates amendments.